

# CITY OF STONECREST, GEORGIA

# CITY COUNCIL WORK SESSION – AGENDA

# 3120 Stonecrest Blvd., Stonecrest, GA 30038

# Monday, June 12, 2023 at 6:00 PM

# Mayor Jazzmin Cobble

Council Member Tara Graves - District 1 Council Member Rob Turner - District 2

Council Member Alecia Washington - District 3 Mayor Pro Tem George Turner - District 4

Council Member Tammy Grimes - District 5

\_\_\_\_\_

Citizen Access: Stonecrest YouTube Live Channel

- I. CALL TO ORDER: George Turner, Mayor Pro-Tem
- **II. ROLL CALL:** Sonya Isom, City Clerk

#### III. AGENDA DISCUSSION ITEMS

- **a. For Discussion** Classification and Compensation Study *City Manager Gia Scruggs and Sheena Horton, MGT Consulting of America LLC*
- <u>b.</u> For Discussion Facility Use Agreement American Red Cross City Manager Gia Scruggs
- **<u>c.</u>** For Discussion Virtual Access to City Meetings Mayor Pro Tem George Turner
- **d.** For Discussion TMOD 23-001 Truck Parking Gravel Lot P&Z Director Ray White
- **e.** For Discussion TMOD 23-002 Arabia Mountain Overlay P&Z Director Ray White
- **f.** For Discussion TMOD 23-003 Public Storage Facilities P&Z Director Ray White
- **g.** For Discussion TMOD 23-004 Food Trucks/Vending *P&Z Director Ray White*

# IV. EXECUTIVE SESSION

(When an executive session is required, one will be called for the following issues: 1) Personnel, 2) Litigation, 3) Real Estate)

# V. ADJOURNMENT

# Americans with Disabilities Act

The City of Stonecrest does not discriminate on the basis of disability in its programs, services, activities and employment practices.

If you need auxiliary aids and services for effective communication (such as a sign language interpreter, an assistive listening device or print material in digital format) or reasonable modification to programs, services or activities contact the ADA Coordinator, Sonya Isom, as soon as possible, preferably 2 days before the activity or event.

Item III. a.



# CITY COUNCIL AGENDA ITEM

SUBJECT: Classification and Compensation Study			
AGENDA SECTION: (a  ☑ PRESENTATION  ☐ NEW BUSINESS	□ PUBLIC HEARING	☐ CONSENT AGENDA  ATE: Click or tap here to enter	
		ACT   POLICY   STATI	US REPORT
ACTION REQUESTED	D: □ DECISION ⊠ DISCU	USSION, □ REVIEW, or □	UPDATE ONLY
<b>Current Work Session:</b>		. & Click or tap to enter a date.	

**SUBMITTED BY:** Gia Scruggs, City Manager

PRESENTER: City Manager Gia Scruggs and Sheena Horton, MGT Consulting of America LLC

**PURPOSE:** The purpose of this item is to present a classification and compensation study that reviews internal equity and external competitiveness. The analysis assesses how well the City's current pay practices align with the larger compensation strategy and to simplify classification structures, identify career progression paths, a review of qualification to assist in the recruitment of talent, and to address recruitment and retention needs.

FACTS: The City Charter requires the city manager to be responsible for a position classification and a pay plan which shall be submitted to the city council for approval. Said plan may apply to all employees of the City of Stonecrest and any of its agencies and offices. The then Acting City Manager previously requested funding to conduct a classification and compensation study and MGT of America Consulting, LLC was chosen to perform the study. After reviewing jobs descriptions, analyzing data, discussions with selected staff, the MGT Consulting team will be presenting their research on market trends regarding compensation. The classification and compensation plan will help guide recruitment and retention strategies for the City of Stonecrest.

Item III. a.



# CITY COUNCIL AGENDA ITEM

**OPTIONS:** Discussion only Click or tap here to enter text.

**RECOMMENDED ACTION:** Choose an item. Click or tap here to enter text.

# **ATTACHMENTS:**

- (1) Attachment 1 Click or tap here to enter text.
- (2) Attachment 2 Click or tap here to enter text.
- (3) Attachment 3 Click or tap here to enter text.
- (4) Attachment 4 Click or tap here to enter text.
- (5) Attachment 5 Click or tap here to enter text.

Item III. b.



# CITY COUNCIL AGENDA ITEM

SUBJECT: Facility Use Agreement American Red Cross	
AGENDA SECTION: (check all that apply)  ☑ PRESENTATION ☐ PUBLIC HEARING ☐ CONSENT AGENDA ☐ OLD BUSINE ☐ NEW BUSINESS ☐ OTHER, PLEASE STATE: Click or tap here to enter text.	SS
CATEGORY: (check all that apply)  □ ORDINANCE □ RESOLUTION □ CONTRACT □ POLICY □ STATUS REPORT □ OTHER, PLEASE STATE: Click or tap here to enter text.	
ACTION REQUESTED: □ DECISION ⊠ DISCUSSION, □ REVIEW, or □ UPDATE ONLY	
Previously Heard Date(s): Click or tap to enter a date. & Click or tap to enter a date.  Current Work Session: Monday, June 12, 2023  Current Council Meeting: Click or tap to enter a date.	
SUBMITTED BY: Gia Scruggs, City Manager	

PRESENTER: City Manager Gia Scruggs

**PURPOSE:** Click or tap here to enter text.

**FACTS:** The American Red Cross provides services to individuals, families, and communities when disasters strike. Safety for all residents and visitors is always at the forefront of the City of Stonecrest. After meeting with the Metro Atlanta American Red Cross earlier this spring, the then Acting City Manager discussed the possibility of having the Browns Mill Recreation Center as a possible shelter for the American Red Cross to deliver services to disaster victims. As a result of the discussions, the City Manager is presenting this agreement to Council for consideration of approval at the June 28, 2023 Council Meeting.

**OPTIONS:** Discussion only Click or tap here to enter text.

**RECOMMENDED ACTION:** Choose an item. Click or tap here to enter text.

#### **ATTACHMENTS:**

Item III. b.



# CITY COUNCIL AGENDA ITEM

- (1) Attachment 1 Facility Use Agreement
- (2) Attachment 2 Click or tap here to enter text.
- (3) Attachment 3 Click or tap here to enter text.
- (4) Attachment 4 Click or tap here to enter text.
- (5) Attachment 5 Click or tap here to enter text.



The American National Red Cross ("Red Cross"), a non-profit corporation chartered by the United States Congress, provides services to individuals, families and communities when disasters strike. The disaster relief activities of the Red Cross are made possible by the American public who support the Red Cross with generous donations. The Red Cross's disaster services are also supported by facility owners who permit the Red Cross to use their buildings as shelters and other service delivery sites for disaster victims. This agreement is between the Red Cross and a facility owner ("Owner") so the Red Cross can use the facility to provide services during a disaster. This agreement only applies when Red Cross requests use of the facility and is managing the activity at the facility.

# **Parties and Facility**

#### Owner:

Full Name of Owner	City of StoneCrest, GA
Address	
24-Hour Point of Contact  Name and Title  Work Phone  Cell Phone	
Address for Official Notices (only if different from above address)	

# Red Cross:

Chapter Name	Greater Atlanta Chapter		
Chapter Address	1955 Monroe Dr NE, Atlanta, GA 30324		
24-Hour Point of Contact  Name and Title  Work Phone  Cell Phone	William O'Neill, Disaster Program Manager 470-201-7920 1-800-Red-Cross		
Address for Official Notices	American Red Cross, Disaster Cycle Services Logistics, 8550 Arlington Blvd., Fairfax, VA 22031		

# Facility:

Insert name and complete street address of building or, if multiple buildings, write "See attached facility list," and attach facility list, including complete street address of each building that is part of this agreement. If the Red Cross will use only a portion of a building, then describe the portion of the building that the Red Cross will use.

Browns Mill Recreation Center 5101 Browns Mill Road Stonecrest, GA 30038



# **Terms and Conditions**

1. <u>Use of Facility</u>: Upon request and if feasible, Owner will permit the Red Cross to use and occupy the Facility on a temporary basis to conduct emergency, disaster-related activities. The Facility may be used for the following purposes (both parties must initial all that apply):

Facility Purpose	Owner Initials	Red Cross Initials
Service Center (Operations, Client Services, or Volunteer Intake)		WO
Storage of supplies		WO
Parking of vehicles		WO
Disaster Shelter		WO .

- 2. <u>Facility Management</u>: The Red Cross will designate a Red Cross official to manage the activities at the Facility ("Red Cross Manager"). The Owner will designate a Facility Coordinator to coordinate with the Red Cross Manager regarding the use of the Facility by the Red Cross.
- 3. Condition of Facility: The Facility Coordinator and Red Cross Manager (or designee) will jointly conduct a survey of the Facility before it is turned over to the Red Cross. They will use the first page of the Red Cross's Facility/Shelter Opening/Closing Form to record any existing damage or conditions. The Facility Coordinator will identify and secure all equipment in the Facility that the Red Cross should not use. The Red Cross will exercise reasonable care while using the Facility and will not modify the Facility without the Owner's express written approval.
- 4. Food Services (This paragraph applies only when the Facility is used as a shelter or service center.): Upon request by the Red Cross, and if such resources are available, the Owner will make the food service resources of the Facility, including food, supplies, equipment and food service workers, available to feed the shelter occupants. The Facility Coordinator will designate a Food Service Manager to coordinate meals at the direction of and in cooperation with the Red Cross Manager. The Food Service Manager will establish a feeding schedule and supervise meal planning and preparation. The Food Service Manager and Red Cross Manager will jointly conduct a pre-occupancy inventory of the food and food service supplies before the Facility is turned over to the Red Cross. When the Red Cross vacates the Facility, the Red Cross Manager and Facility Coordinator or Food Service Manager will conduct a post-occupancy inventory of the food and supplies used during the Red Cross's activities at the Facility.
- 5. <u>Custodial Services</u> (*This paragraph applies only when the Facility is used as a shelter or service center.*): Upon request of the Red Cross and if such resources are available, the Owner will make its custodial resources, including supplies and workers, available to provide cleaning and sanitation services at the Facility. The Facility Coordinator will designate a Facility Custodian to coordinate these services at the direction of and in cooperation with the Red Cross Manager.
- 6. <u>Security/Safety</u>: In coordination with the Facility Coordinator, the Red Cross Manager, as he or she deems necessary and appropriate, will coordinate with law enforcement regarding any security and safety issues at the Facility.
- 7. <u>Signage and Publicity</u>: The Red Cross may post signs identifying the Facility as a site of Red Cross operations in locations approved by the Facility Coordinator. The Red Cross will remove such signs when the Red Cross concludes its activities at the Facility. The Owner will not issue press releases or other publicity concerning the Red Cross's activities at the Facility without the written consent of the Red Cross Manager. The Owner will refer all media questions about the Red Cross activities to the Red Cross Manager.
- 8. Closing the Facility: The Red Cross will notify the Owner or Facility Coordinator of the date when the Red Cross will vacate the Facility. Before the Red Cross vacates the Facility, the Red Cross Manager and Facility Coordinator will jointly conduct a post-occupancy inspection, using the second page of the Shelter/Facility Opening/Closing Form, to record any damage or conditions.







9.	Fee (This paragraph does not apply when the Facility is used as a shelter. The Red Cross does not pay fees to
	use facilities as shelters.): Both parties must initial one of the two statements below:

a.	Owner initials: Red Cros		
b.	The Red Cross will pay \$0 Facility. Owner initials:	_ per <sup>Day</sup> _ Red Cross	for the right to use and occupy the sinitials:

- 10. <u>Reimbursement</u>: Subject to the conditions in paragraph 10(e) below, the Red Cross will reimburse the Owner for the following:
  - a. Damage to the Facility or other property of Owner, reasonable wear and tear excepted, resulting from the operations of the Red Cross. Reimbursement for facility damage will be based on replacement at actual cash value. The Red Cross, in consultation with the Owner, will select from bids from at least three reputable contractors. The Red Cross is not responsible for storm damage or other damage caused by the disaster.
  - b. Reasonable costs associated with custodial and food service personnel and supplies which would not have been incurred but for the Red Cross's use of the Facility. The Red Cross will reimburse at per-hour, straight-time rate for wages actually incurred but will not reimburse for (i) overtime or (ii) costs of salaried staff.
  - c. Reasonable, actual, out-of-pocket costs for the utilities indicated below, to the extent that such costs would not have been incurred but for the Red Cross's use of the Facility. (Both parties must initial all utilities that may be reimbursed by the Red Cross):

	Owner Initials	Red Cross Initials
Water		WO
Gas		WO
Electricity		WO
Waste Disposal		WO

- d. The Owner will submit any request for reimbursement to the Red Cross within 60 days after the occupancy of the Red Cross ends. Any request for reimbursement must be accompanied by supporting invoices. Any request for reimbursement for personnel costs must be accompanied by a list of the personnel with the dates and hours worked.
- e. If the disaster is a Federally-declared disaster and Owner is a municipal or state government entity, then the Owner will work with appropriate emergency management agencies to seek cost reimbursement through the Federal Emergency Management Agency's program for administering Public Assistance Category B under the Robert T. Stafford Act. The Red Cross is not obligated to reimburse the Owner for costs covered by Public Assistance Category B.
- 11. <u>Insurance</u>: The Red Cross shall carry insurance coverage in the amounts of at least \$1,000,000 per occurrence for Commercial General Liability and Automobile Liability. The Red Cross shall also carry Workers' Compensation coverage with statutory limits for the jurisdiction within which the facility is located and \$1,000,000 in Employers' Liability.
- 12. <u>Indemnification</u>: The Red Cross shall defend, hold harmless, and indemnify Owner against any legal liability, including reasonable attorney fees, in respect to claims for bodily injury, death, and property damage arising from the negligence of the Red Cross during the use of the Facility.
- 13. <u>Term</u>: The term of this agreement begins on the date of the last signature below and ends 30 days after written notice by either party.

3



# Facility Use Agreement Item III. b.

<u>Digital Signature:</u> Each party agrees that either party's execution of this agreement by DIGITAL signature (whether ELECTRONIC or encrypted) is expressly intended to authenticate this AGREEMENT and to have the same force and effect as manual signatures. The term DIGITAL signature means any electronic sound, symbol, or process attached to or logically associated with a record and executed and adopted by a party with the intent to sign such record, including facsimile or email electronic signatures. The use of digital signatures is intended to facilitate more efficient execution and delivery of signed documents.

	The American National Red Cross	
Owner (Legal Name)	(Legal Name)	
By (Signature)	By (Signature)	
	William O'Neill	
Name (Printed)	Name (Printed)	
	Disaster Program Manager	
Title	Title	
Date	Date	

Item III. c.



# CITY COUNCIL AGENDA ITEM

SUBJECT: Virtual Access to City Meetings		
AGENDA SECTION: (check all that apply)  ☑ PRESENTATION ☐ PUBLIC HEARING ☐ CONSENT AGENDA ☐ OLI ☐ NEW BUSINESS ☐ OTHER, PLEASE STATE: Click or tap here to enter text.	D BUSINESS	
CATEGORY: (check all that apply)  □ ORDINANCE □ RESOLUTION □ CONTRACT □ POLICY □ STATUS REPORT  ■ OTHER, PLEASE STATE: Discussion	ORT	
ACTION REQUESTED: □ DECISION ⊠ DISCUSSION, □ REVIEW, or □ UPDAT	ΓE ONLY	
Previously Heard Date(s): Click or tap to enter a date. & Click or tap to enter a date.  Current Work Session: Monday, June 12, 2023  Current Council Meeting: Click or tap to enter a date.		
SUBMITTED BY: George Turner, Mayor Pro Tem		
PRESENTER: Mayor Pro Tem George Turner		
PURPOSE: To discuss virtual access to city council meetings and board/committee meeting	gs.	
FACTS: Click or tap here to enter text.		
OPTIONS: Discussion only Click or tap here to enter text.		
<b>RECOMMENDED ACTION:</b> Choose an item. Click or tap here to enter text.		
ATTACHMENTS:  (1) Attachment 1 - Click or tap here to enter text.  (2) Attachment 2 - Click or tap here to enter text.		
(3) Attachment 3 - Click or tan here to enter text		

(4) Attachment 4 - Click or tap here to enter text.(5) Attachment 5 - Click or tap here to enter text.



# CITY COUNCIL AGENDA ITEM

SUBJECT: TMOD-23-001 Truck Parking Gravel Lots				
AGENDA SECTION: (check all that apply)				
☑ PRESENTATION         ☐ PUBLIC HEARING         ☐ CONSENT AGENDA         ☐ OLD BUSINES				
☐ NEW BUSINESS ☐ OTHER, PLEASE STATE:				
CATEGORY: (check all that apply)				
$oxed{oxed}$ ORDINANCE $oxed{\Box}$ RESOLUTION $oxed{\Box}$ CONTRACT $oxed{\Box}$ POLICY $oxed{\Box}$ STATUS REPORT				
☐ OTHER, PLEASE STATE:				
ACTION REQUESTED: $\square$ DECISION $\boxtimes$ DISCUSSION, $\square$ REVIEW, or $\square$ UPDATE ONLY				
Previously Heard Date(s): April 10, 2023 & March 13, 2023				
Current Work Session: Monday, June 12, 2023				
<b>Current Council Meeting:</b>				
SUBMITTED BY: Tre'Jon Singletary, Senior Planner				
PRESENTER: Ray White, Planning and Zoning Director				
<b>PURPOSE:</b> The intent of the Gravel Parking Text Amendment, TMOD-23-001, is to provide guidelines requirements and improve the appearance of parking lots.				

**FACTS:** CPIM was held on May 11, 2023. Planning Commission is June 6, 2023. There are approximately twelve (12) current Trucking Parking Lots within the City of Stonecrest. The current Zoning Ordinance classifies Trucking Parking as Truck Stops. The staff is proposing a change to the Zoning Ordinance,

Chapter 27

**OPTIONS:** Discussion only

**RECOMMENDED ACTION:** Approval

# **ATTACHMENTS:**

(1) Attachment 1 - Staff Report



# CITY COUNCIL AGENDA ITEM

- (2) Attachment 2 Existing Gravel Parking Lot Locations
- (3) Attachment 3 Staff's Presentation
- (4) Attachment 4 -
- (5) Attachment 5 -

Raymond White Director Planning and Zoning Department



Matthew Williams Deputy Director Planning and Zoning Department

**TO:** Mayor & Council

FROM: Planning and Zoning Department

SUBJECT: TMOD-23-001

ADDRESS: City-Wide

WORK SESSION DATE: June 12, 2023

**Summary:** The intent of the Gravel Parking Text Amendment, TMOD-23-001, is to provide guidelines, requirements and improve the appearance of parking lots.

**STAFF RECOMMENDATION:** APPROVAL



Planning & Zoning
Department

# **FACTS & ISSUES**

- CPIM
  - May 11, 2023
- Planning Commission
  - June 6, 2023
- There are approximately twelve (12) current Trucking Parking Lots within the City of Stonecrest
- The current Zoning Ordinance classifies Trucking Parking as Truck Stops.
- The staff is proposing a change to the Zoning Ordinance, Chapter 27

# **Attachment(s) Included:**

- Revisions to the Zoning Ordinance regarding Trucking Parking/Terminal
- Existing trucking parking within the City of Stonecrest



Planning & Zoning Department

# TMOD-23-001 STONECREST ZONING ORDINANCE UPDATE

# Revision to the Zoning Ordinance, Chapter 27

Sec. 4.2.54. - Truck Stop and Truck Terminal

The following provisions apply to truck stops **and truck terminals** whether designed as a primary use or accessory use as part of an industrial development:

- A. Truck stops and truck terminals shall be permitted only on parcels of ten acres or more.
- B. Entrance drives for truck stops **and truck terminal** facilities shall not be closer than 300 feet from any point of an interstate highway interchange.
- C. Truck stops **and truck terminals** shall meet all state and federal environmental guidelines and requirements.
- D. Minimum office space of twenty (20) percent of the total non-repair-use structures.
- E. Structures shall be consisted of face brick, granite, stone, marble, terrazzo, architecturally treated reinforced concrete slabs, either fluted or with exposed aggregate, insulated window wall panels or stainless steel, porcelain-treated steel, anodized or other permanently finished aluminum.
- F. Truck courts, trucks, and trailers must be located behind a fence or masonry wall no less than eight (8) feet in height. The fence may not encroach into the front yard area past the front edge of the building. In addition, trucks and trailers must be parked in an orderly fashion and on surfaces paved with asphalt or concrete.
- G. Each site shall have a landscape buffer of fifty (50) feet in width along any right-of-way.
- H. Any truck repair must be performed inside an enclosed building.
- I. Permissible in M (Light Industrial) and M2 (Heavy Industrial) Zoning Districts only.
- J. *Drainage:* Parking areas must be constructed to allow proper drainage which shall be subject to the review and approval of the Department of Planning and Zoning.
- K. *Striping:* To facilitate movement and to help maintain an orderly parking arrangement, all parking spaces shall be clearly striped with paint.



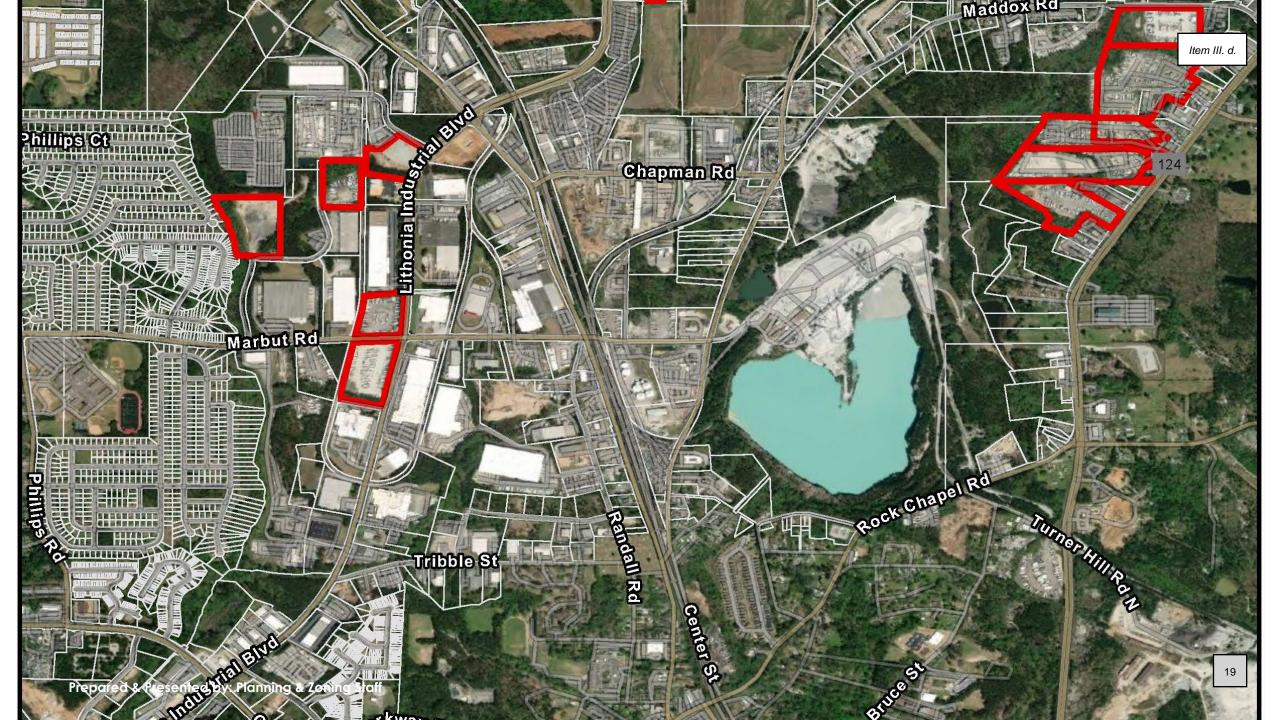
Planning & Zoning Department

# Sec. 9.1.3. – Define terms.

*Truck stop* means any building, premises, or land in which or upon which a business, service, or industry involving the maintenance, servicing, storage, or repair of commercial vehicles is conducted or rendered, including the dispensing of motor fuel or other petroleum products directly into such commercial vehicles and the sale of accessories or equipment for trucks and similar commercial vehicles. A truck stop may also include overnight accommodations and restaurant facilities primarily for the use of truck crews.

*Truck terminal* means an area and building where vehicles load and unload cargo and freight and where the cargo and freight may be broken down or aggregated into smaller or larger loads for transfer to other vehicles or modes of transportation.

# Existing Gravel Parking Lot Locations



# Current Definitions

- Truck stop means any building, premises, or land in which or upon which a business, service, or industry involving the maintenance, servicing, storage, or repair of commercial vehicles is conducted or rendered, including the dispensing of motor fuel or other petroleum products directly into such commercial vehicles and the sale of accessories or equipment for trucks and similar commercial vehicles. A truck stop may also include overnight accommodations and restaurant facilities primarily for the use of truck crews.
- Truck terminal means an area and building where vehicles load and unload cargo and freight and where the cargo and freight may be broken down or aggregated into smaller or larger loads for transfer to other vehicles or modes of transportation.

# Sec. 4.2.54. - Truck Stop and Truck Terminal

The following provisions apply to truck stops and truck terminals whether designed as a primary use or accessory use as part of an industrial development:

- A. Truck stops and truck terminals shall be permitted only on parcels of ten acres or more.
- B. Entrance drives for truck stops and truck terminal facilities shall not be closer than 300 feet from any point of an interstate highway interchange.
- C. Truck stops and truck terminals shall meet all state and federal environmental guidelines and requirements.
- D. Minimum office space of twenty (20) percent of the total non-repair-use structures.
- E. Structures shall be consisted of face brick, granite, stone, marble, terrazzo, architecturally treated reinforced concrete slabs, either fluted or with exposed aggregate, insulated window wall panels or stainless steel, porcelain-treated steel, anodized or other permanently finished aluminum.
- F. Truck courts, trucks, and trailers must be located behind a fence or masonry wall no less than eight (8) feet in height. The fence may not encroach into the front yard area past the front edge of the building. In addition, trucks and trailers must be parked in an orderly fashion and on surfaces paved with asphalt or concrete.
- G. Each site shall have a landscape buffer of fifty (50) feet in width along any right-of-way.
- H. Any truck repair must be performed inside an enclosed building.
- I. Permissible in M (Light Industrial) and M2 (Heavy Industrial) Zoning Districts only.
- J. *Drainage*: Parking areas must be constructed to allow proper drainage which shall be subject to the review and approval of the Department of Planning and Zoning.
- K. *Striping:* To facilitate movement and to help maintain an orderly parking arrangement, all parking spaces shall be clearly striped with paint.

# Recommended Sec. 4.2.54 – Trck Stop

# What changed?

- Included the use of "Truck Terminals" to the section
- ► Added eight (8) supplemental regulations
  - ▶ D K



# CITY COUNCIL AGENDA ITEM

SUBJECT: TMOD-	-23-002 -Arabia Mountain	n Overlay	
AGENDA SECTION: (  ☑ PRESENTATION  ☐ NEW BUSINESS		□ CONSENT AGENDA TE:	⊠ OLD BUSINESS
CATEGORY: (check an   ✓ ORDINANCE ☐ RI  ☐ OTHER, PLEASE S	ESOLUTION   CONTRAC	CT □ POLICY □ STATI	US REPORT
ACTION REQUESTE	D: □ DECISION ⊠ DISCUS	SSION, □ REVIEW, or □	UPDATE ONLY
•	(s): Monday, March 13, 2023 (s): Monday, June 12, 2023 (ng:	& April 10, 2023	
SUBMITTED BY: Tre	'Jon Singletary, Senior Planner	•	

PRESENTER: Ray White, Planning and Zoning Director

**PURPOSE:** To provide for control of clearing and lot grading. To modify minimum lot area and provide preliminary plat approval and subdivision.

**FACTS:** CPIM was May 11, 2023. Planning Commission is June 6, 2023. Arabia Mountain Conservation Overlay District (AMCOD) is one of the newest Overlay District to be adopted within the city's zoning ordinance. The AMCOD aims to provide reasonable and creative planning and development while preserving the natural landform and features. The staff is proposing a change to the Zoning Ordinance, Chapter 27.

**OPTIONS:** Discussion only.

**RECOMMENDED ACTION:** Approval

#### **ATTACHMENTS:**

S:\Community Development\Meetings - City Council\2023\4. June 12 WS\TMOD-23-002 Arabia Mtn

Overlay\TMOD-23-002 Arabia Mountain Conservation Overlay District (AMCOD) Cover Agenda.docx Revised

4/8/2022

TMO



# CITY COUNCIL AGENDA ITEM

- (1) Attachment 1 Staff's Report
- (2) Attachment 2 Staff's Presentation
- (3) Attachment 3 -
- (4) Attachment 4 -
- (5) Attachment 5 -

Raymond White Director Planning and Zoning Department



Matthew Williams Deputy Director Planning and Zoning Department

**TO:** Mayor and Council

FROM: Planning and Zoning Department

SUBJECT: TMOD-23-002

ADDRESS: City-Wide

WORK SESSION DATE: June 12, 2023

**Summary:** To provide for control of clearing and lot grading. To modify minimum lot area and provide preliminary plat approval and subdivision.

STAFF RECOMMENDATION: APPROVAL



Planning & Zoning Department

# **FACTS & ISSUES**

- CPIM
  - May 11, 2023
- Planning Commission
  - June 6, 2023
- Arabia Mountain Conservation Overlay District (AMCOD) is one of the newest Overlay District to be adopted within the city's zoning ordinance.
- The AMCOD aims to provide reasonable and creative planning and development while preserving the natural landform and features.
- The staff is proposing a change to the Zoning Ordinance, Chapter 27

# **Attachment(s) Included:**

• Revisions to the Zoning Ordinance regarding AMCOD



Planning & Zoning Department

# TMOD-23-002 STONECREST ZONING ORDINANCE UPDATE

# Revision to the Zoning Ordinance, Chapter 27

27-3.4 - DIVISION 4- ARABIA MOUNTAIN CONSERVATION OVERLAY DISTRICT

# Sec. 3.4.1. - Title.

The provisions contained within this division are the regulations of the Arabia Mountain Conservation Overlay District.

# Sec. 3.4.2. - Purpose and intent.

The purpose and intent of the city council in establishing the Arabia Mountain Conservation Overlay District (AMCOD) is as follows:

- A. To provide for the protection of natural resources and of scenic views of areas within the boundaries of the AMCOD, so as to protect and enhance the public welfare associated with these natural resources and the aesthetic qualities within this area, consistent with the policies of the Stonecrest Comprehensive Plan;
- B. To provide reasonable and creative planning and development within the AMCOD while preserving the natural landform and features, trees and tree canopy, and the views to and from Arabia Mountain as indicated on the adopted map;
- C. To assure that all activities and authorized uses of land allowed within the AMCOD, whether allowed uses or permitted uses, are activities or uses which are designed so as not to detract from or damage the protected natural resources and scenic beauty of this district;
- D. To encourage and promote the dedication of conservation easements to appropriate public and not-for-profit entities established and authorized to hold easements in perpetuity pursuant to the Georgia Uniform Conservation Easement Act (O.C.G.A. 44-10 and 12-6A), for the purposes of protecting historical and arch logical areas, the habitat of endangered or threatened animal and plant species (as defined in the federal Endangered Species Act U.S.C. 1531 and the Endangered Wildlife Act of 1973), providing passive recreational and educational opportunities, preserving the cultural history of the area, protecting open space within the city, and protecting scenic views to and from Arabia Mountain; and
- E. To provide consistent development standards that will adhere to common design characteristics that



Planning & Zoning Department

include but are not limited to: deep setbacks from the main road; strategic buffer zones; home "clustering"; shorter streets within a development and shared open spaces connected by trails, walkways and paths.

#### Sec. 3.4.3. - District boundaries.

The boundaries of the AMCOD shall be depicted on the official zoning maps entitled "Official Zoning Map, City of Stonecrest, Georgia, Arabia Mountain Conservation Overlay District")(the "AMCOD overlay maps"). The Official Zoning Map, City of Stonecrest, Georgia, Arabia Mountain Conservation Overlay District, to be adopted contemporaneously with this chapter, together with all explanatory information contained or referenced thereon, is hereby adopted by reference and declared to be a part of this chapter.

The AMCOD overlay maps shall be adopted contemporaneously with this chapter in digital format and contained on a compact disk to be maintained in its original, unedited and unaltered form by the clerk to the city council. A printed copy of the compact disk's contents depicting the AMCOD overlay maps on the date of its initial adoption shall also be maintained in its original, unedited and unaltered form by the clerk to the city council.

# Sec. 3.4.4. - Applicability of regulations.

This division establishes standards and procedures that apply to the development of any lot or portion thereof which is in whole or in part contained within the boundaries of the AMCOD. The procedures, standards, and criteria shall apply only to that portion of the subject property within the boundaries of the district.

# Sec. 3.4.5. - Principal uses and principal structures.

- A. The principal uses of land and structures which are allowed in the AMCOD are as is provided by the applicable underlying zoning district, except for those listed in B below, subject to the limitations and standards contained within this district. Additional permitted uses are as follows:
- 1. Recreation, passive and Nature preserve.
- Dog Parks
- 3. Bed and Breakfast homes
- 4. Outdoor Concert halls
- 5. Urban Gardens
- B. Prohibited uses. The following principal uses of land and structures shall be prohibited within the AMCOD:
- Sexually-oriented businesses
- Drive-in Theater
- 3. Fairground or Amusement Park
- 4. Swimming pools as part of a commercial Recreation, Outdoor use or Recreation club; but not including



Planning & Zoning Department

swimming pools incidental to Open space, clubhouse or pool amenity.

- 5. Coliseum or stadium, except for outdoor Concert Halls
- 6. Nightclub or late-night establishment
- 7. Outdoor storage, mini-warehouses, and storage buildings
- 8. Pawn shops
- 9. Mortuary or Crematorium
- 10. Alcohol Outlets
- 11. Salvage yards and junk yards
- 12. Motel or Extended Stay Motel
- 13. Shelter for homeless persons
- 14. Transitional housing facility
- 15. Fuel Dealers, Fuel Pumps and Accessory Fuel Pumps
- 16. Automobile and truck rental and leasing, Automobile brokerage, Automobile mall, Automobile recovery and storage, Automobile rental and leasing, Automobile repair and maintenance, major, Automobile repair and maintenance, minor, Automobile sales, Automobile service station, Automobile upholstery shop, Automobile wash/wax service, Recreational vehicle/boat sales and service, Freight service, Transportation equipment and storage or maintenance (vehicle), and Vehicle storage yard
- 17. Commercial parking garage/structure; Commercial parking lots
- 18. Convenience store
- 19. Drive-through facilities
- 20. Personal service establishments
- 21. Check cashing facility
- 22. Heavy equipment storage
- 23. Truck stops
- 24. Warehouses
- 25. Solid waste disposal, Private industry solid waste disposal facility
- 26. Bus station or terminal
- 27. Ambulance service facility, Private ambulance service, Dispatch office

# Sec. 3.4.6. - Accessory uses and accessory structures.

The accessory uses of land and structures which are allowed in the AMCOD are as is provided by the applicable underlying zoning district, subject to the limitations and standards contained within this division.

#### Sec. 3.4.7. - Lot coverage.

Except as provided in Sec. 3.4.9, lot coverage within the AMCOD shall not exceed twenty-five (25) percent of net lot area.



Planning & Zoning Department

# Sec. 3.4.8. - Clearing and grading of lots.

No **individual** lot shall be cleared and graded to an extent exceeding thirty-five (35) percent of the net lot area. Said limitation is intended to permit twenty-five (25) percent lot coverage as allowed in section 3.4.7 above, and to permit appropriate slopes from the remaining natural land contours to the finished site grades.

# Sec. 3.4.9- Development Standards

There shall be no impervious surfaces within the seventy-five (75) foot stream buffer. All dwelling units shall be provided convenient access to all green space throughout the development via pedestrian paths or trails.



#### A. Conservation Communities (residential /subdivisions)

Maximum density: Eight (8) dwelling units to the acre of total land area excluding undevelopable areas listed below:

- 1. Streams and stream buffers
- 2. Wetlands
- 3. Rock outcroppings
- 4. Slopes steeper than 1:2 slope
- 5. Sites of archaeological significance
- 6. Floodplains
- 7. Areas intended to be dedication for right of way.

*Minimum lot width:* **Seventy (70)** feet as measured from the front building setback line; except for a lot on a culde-sac, which shall have a measurement of **thirty-five (35)** feet

*Minimum lot area*: **Seven thousand five hundred** (7,500) square feet, except that each lot on the periphery of the **entire** development (all sides) is at least **ten thousand** (10,000) square feet.

Minimum side-yard setback: ten (10) feet

Maximum single-family dwelling lot coverage: 50%

Greenspace: Thirty (30) percent of the total land area must be designated greenspace. Sixty (65) percent of the



Planning & Zoning Department

greenspace should be in a contiguous tract.

Green space may consist of:

- 1. Natural undisturbed areas
- 2. Passive recreational areas
- 3. Trails and Green ways
- 4. Bikeways and paths
- 5. Mature wooded areas

Greenspaces shall be preserved and maintained by one of the following:

- 1. Establishment of a mandatory homeowner's association (HOA) to own and maintain the common green space.
- 2. Dedication of legally described and platted "greenspace" to a land trust.

Minimum building setback adjacent to public or private street(s):

- From thoroughfares, arterials and collectors: 30 ft.
- Local streets: 20 ft.

# **Preliminary Plat Approval**

If the applicant chose to use Cluster Development as shown in this section, applicant shall submit the following:

- A preliminary plat for the traditional lot-layout using the underlaying zoning shall be submitted.
- A preliminary plat showing the cluster lot-layout using the overlay standards shall be submitted.
- The number of lots shall be the same for both traditional lot-layout and cluster lot-layout.
- B. *Road Specifications*. All roads shall be built in accordance with Chapter 14. In the event of a conflict, the provisions of this section shall be controlled. The design of the streets must be designed as noted below with the approval of the City Engineer:
  - 1. Minimal amount of cul-de-sac streets by providing more than one entrance to the to the development and interconnect streets as much as possible.
  - 2. Cul-de-sac streets must minimize the amount of impervious surface by limiting the internal radius to thirty (35) feet and the width of the paved lane to sixteen (16) feet. Use grass and vegetation for the inner circle of turnarounds, rather than paving the whole area. Declare the HOA responsible for the



Planning & Zoning
Department

maintenance of the grassy area in the neighborhood bylaws.

- 3. Omit curbs where possible.
- 4. As an alternative to curbs and gutters, allow run off from roofs and pavements to pass immediately through grass swales or infiltration basins. Use plant materials that will absorb rainwater and act as a natural filter to oil and pollution.
- 5. Provide marked, paved paths for non-vehicular traffic with in the development and connecting neighboring residential and commercial areas.
- C. *Buffer Requirements*. An exterior boundary buffer is required (per community/subdivision). The land area designated to the exterior buffer may be used as part of the required greenspace. The buffer area shall not be included as part of any platted residential lot within the community/subdivision.

Lots less than 10,000 sq. ft. 25 ft.

Lots between 10,000-15,000 sq. ft. 30 ft.

Lots greater than 15,000 sq. ft. 50 ft.

D. *Trails*. Trails may be constructed within the buffer. The maximum width is eight (8) feet and must be located within the first twenty-five (25) percent of the buffer furthest from the exterior boundary line.

# Sec. 3.4.9.1 – Non-residential zoning district dimensional requirements.

All non-residential districts shall be developed in accordance with the regulations for the Neighborhood Shopping (NS) District.

#### Sec. 3.4.9.1.a Design Standards

Buildings. New commercial buildings and renovations shall conform to the guidelines noted below.

- Pedestrian Amenities. All buildings shall be configured to allow safe, convenient, direct and
  continuous access for pedestrians to all primary building entrances. Principle building entry shall
  open directly on to the public right-of-way.
- 2. "Build-to" line (i.e. "Building façade line"). The building shall be setback five (5) feet from the buildable areas as indicated within in their approved site plan. Awnings and canopies are not counted in building façade line determination. Permanent structures other than buildings, such as ATMs and similar elements, shall not be located closer to the street than the building façade lines.
- 3. *Building height*. All new buildings shall be no more than two (2) stories, maximum height thirty (35) feet.
- 4. *Façade articulation*. Street-facing building facades shall be horizontally divided by floors using architectural means such as string courses, recesses, reveals or the like. They shall also be vertically



Planning & Zoning Department

divided utilizing Major and Minor Articulations to create visual interest and avoid monotony.

- a. Major Articulations shall occur at least every sixty (60) feet of horizontal façade length and may be accomplished through: a change of façade materials extending from grade through the cornice; change in storefront systems; physical off-sets; and/or similar means intended to convey the impression of separate buildings.
- b. Minor Articulations shall occur approximately every thirty (30) feet of horizontal façade length and may be accomplished by: the use of pilasters; the use of off-sets; or similar means intended to create the appearance of structural bays.
- 5. *Entrances*. All first story uses adjacent to a sidewalk shall have a primary pedestrian entrance, which faces, is visible from, and is directly accessible from said sidewalk. All first story businesses with more than sixty (60) feet of frontage along sidewalks shall provide one (1) pedestrian entrance for every sixty (60) linear feet of frontage or fraction thereof.
- 6. *Parking:* Parking areas should be located to the side or rear of the building. When parking areas are located in front of the building, a buffer of 10 feet of shrubbery or landscape trees is required. All vegetation should be native to the region.
  - Cross Access: In order to reduce traffic conflicts, cross access drives with adjacent properties must be considered. This may include the interconnection of parking areas or a shared drive between properties.
- 7. Storefront canopies at least five (5) feet in depth extending over the sidewalk are recommended at all retail frontage for relief from inclement weather and for shade. These should be roofed with glass, metal, or fabric wholly supported by brackets or cables attached to the building façade. Columns to support canopies are not permitted in the public right of way (hereafter called "R.O.W."). Awnings and canopies shall not include signage on them, except when such signage is located within an apron that is less than twelve inches in height and is subject to all other applicable sign requirements of this document.
- 8. Building Finish Materials. Each street-facing building facade shall have an exterior finish skin primarily of Lithonia tidal grey granite. Material that may be combined with granite is limited to: wood, exterior brick, cementitious stucco, rustic or cut stone, architectural cast concrete, and glass panels. No more than two additional materials may be used. Concrete masonry units or artificial materials having the appearance of wood, and/or stone are not permitted as a finish material.

Decorative embellishments shall be permanent in nature and shall be of the following materials: copper, brass, bronze, cast concrete, formed exterior plaster, porcelain tile, terracotta, formed metals, glass, wood. No artificial materials having the appearance of wood, and/or stone should be used.



Planning & Zoning Department

Primary building façade materials shall be combined only horizontally, with the heavier appearing one(s) below the lighter appearing (ones). This shall not apply to embellishments, storefronts systems, or windows frames.

*Awnings*. Awnings shall be of canvas and similar fabrics, fixed metal, or similar materials. Internally lit awnings and canopies that emit light through the awning or canopy material are prohibited.

- 9. *Lighting*. Building facades facing a public R.O.W. shall be illuminated for safety and aesthetics. The lighting shall be designed to avoid producing glare in the public R.O.W.. Lighting should be downcast with a zero-degree tilt. Fixtures should not exceed 15 feet in height. Light spillage onto adjacent residential properties shall be minimized by cutoff luminaires.
- 10. *Utility service lines*. Must be provided via underground conduit or pipes. Overhead utility service is not permissible in the Overlay. New construction on existing sites within Overlay must include replacement of all above-ground utility service lines with underground service or otherwise fully concealed utility service to buildings and sites.
- 11. *Building Numbering*. Building numbering shall be located above or beside primary entrances of building. Numbering shall be clearly visible from sidewalks. All numbering shall be 6 inches in height.
- 12. Dumpsters, Loading Areas and Mechanical Electrical and Plumbing Features shall be screened so as not to be visible from any public plaza, outdoor dining area, public R.O.W., or residential area. All dumpsters shall be located behind buildings and shall be enclosed by opaque fences or walls made of stone, brick, wood, or stucco; and these enclosures shall have opaque gates made of wood or metal. Chain-link gates are not permitted.

*Rooftop Mechanical* features shall be set at least ten (10) feet from the edges of roofs and screened vertically from view through use of parapet walls or similar features. Additionally, all such features greater than five (5) feet in height shall be set at least twenty (20) feet behind front building façades.

# Sec. 3.4.9.2 - Height limitation.

- A. Except as provided in section 5.2.5, and in subsection B., no building or structure within the Arabia Mountain Natural Resource Protection Overlay District shall exceed a height of thirty-five (35) feet, all other requirements of this chapter notwithstanding.
- B. If the placement of a telecommunications tower or antenna within this overlay district in excess of thirty-five (35) feet in height is mandated by federal law, said tower or antenna, in addition to meeting all other standards and criteria applicable thereto, shall meet the following design requirements:
  - 1. No portion of any such tower or antenna shall extend a distance of more than ten (10) feet above the



Planning & Zoning Department

- top of the tree canopy existing on the lot upon which the tower or antenna is placed. If no tree canopy exists on said lot, then no portion of such tower or antenna shall extend a distance of more than ten (10) feet above the top of the tree canopy closest to such tower or antenna.
- 2. All portions of a tower or antenna that extend above the top of the existing mature tree canopy pursuant to subsection B.1., shall consist of an alternative tower structure that is designed and colored in a way that blends said tower or antenna with the closest tree canopy to a degree that renders said tower or antenna indistinguishable from said tree canopy at a distance of two hundred (200) feet measured horizontally from said tower or antenna.

# Sec. 3.4.10. - Tree removal and replacement.

No trees other than dead, dangerous or diseased trees shall be removed from any lot except within areas of permissible grading as provided in section 3.4.8 above. Removal of trees should be certified by an arborist and/or by city permit.

No Clear cutting or mass grading is allowed with Arabia Mountain Conservation Overlay District.

#### Sec. 3.4.11. - Protection of steep slopes.

No lot or portion of a lot having a grade in excess of fifteen (15) percent shall be altered.

#### Sec. 3.4.12. - Driveways.

The director of planning is authorized to approve shared driveways for two (2) or more dwellings within the Arabia Mountain Natural Resource Protection Overlay District in order to minimize lot coverage and tree removal within the district.

# Sec. 3.4.13. - Recording of conservation easements.

The director of planning shall record, after approval by the city attorney and the city council, conservation easements within the Arabia Mountain Natural Resource Protection Overlay District which are made in favor of City of Stonecrest, Georgia.

# Sec. 3.4.14. - Notation of all conservation easements on official zoning maps.

The director of planning shall cause to be noted on the official zoning maps any conservation easements granted within the district to any public or private entity authorized to hold such easements.

#### Sec. 3.4.15. - Lighting.

No light standard shall be installed that extends above the height of the tree canopy. No lighting element of any kind shall be placed upon any structure so as to extend above the height of the tree canopy. No light spillage of any



Planning & Zoning Department

kind is permitted above said tree canopy except as may be otherwise required by any applicable requirement of federal, state or local law.

#### Sec. 3.4.16. - Density bonus.

The director of planning is authorized to approve an increase of up to twenty-five (25) percent in housing density within the district for any parcel of land having a single-family residential zoning classification. In making the application to the director of planning the applicant shall present a site plan in which required lot coverage limitations are met. The site plan shall further demonstrate that the tree canopy will be preserved and protected. In approving any such plan, the director of planning is authorized to approve gravel or other permeable surface for driveways and parking areas where it is demonstrated that such permeable surface will aid in minimizing damage to the root system of trees and will prevent the impaction of soil under the canopies of trees. It is the intent of these regulations that houses be clustered rather than spread out to protect and preserve the tree canopy which is essential to the maintenance of the character of the district.

# Sec. 3.4.17. - Approval of plats where density bonus permitted.

The director of planning is authorized to record plats in which a density bonus has been approved pursuant to section 3.4.16 above. The approval of any such plat shall be noted on the official zoning map by the director of planning.

# Sec. 3.4.18. - AMCOD Advisory Committee

The Mayor and City Council may create an AMCOD advisory committee pursuant to Chapter 2. The AMCOD advisory committee may meet with applicants for variances, rezoning and special land use permit applications prior to the submission of the application to the Planning Commission or Board of Zoning Appeals. The AMCOD advisory committee shall act in an advisory capacity only and may present its recommendations on each application in writing to the Planning Commission or Board of Zoning Appeals, applying the standards or criteria contained in Article 7. The failure of the AMCOD to make a recommendation on an application shall not invalidate any zoning decision or decision on a variance and shall not be a condition precedent to final action on the application.

### Facts

- Arabia Mountain Conservation Overlay District (AMCOD) is one of the newest Overlay District to be adopted within the city's zoning ordinance.
- ► The AMCOD aims to provide reasonable and creative planning and development while preserving the natural landform and features.
- ▶ The staff is proposing a change to the Zoning Ordinance, Chapter 27

Maximum density: Eight (8) dwelling units to the acre of total land area excluding undevelopable areas listed below:

- 1. Streams and stream buffers
- 2. Wetlands
- 3. Rock outcroppings
- 4. Slopes steeper than 1:2 slope
- 5. Sites of archaeological significance
- Floodplain
- 7. Areas intended to be dedication for right of way

Minimum lot width: Seventy (70) feet as measured from the front building setback line; except for a lot on a cul-de-sac, which shall have a measurement of thirty-five (35) feet

Minimum lot area: Seven thousand five hundred (7,500) square feet, except that each lot on the periphery of the entire development (all sides) is at least ten thousand (10,000) square feet.

Minimum side-yard setback: 10 ft.

Maximum single-family dwelling lot coverage: 50%

Greenspace: Thirty (30) percent of the total land area must be designated greenspace. Sixty (65) percent of the greenspace should be in a contiguous tract.

Green space may consist of:

- . Natural undisturbed areas
- Passive recreational areas
- Trails and Green ways
- Bikeways and paths
- . Mature wooded areas

Greenspaces shall be preserved and maintained by one of the following:

- Establishment of a mandatory homeowner's association (HOA) to own and maintain the common green space.
- Dedication of legally described and platted "greenspace" to a land trust.

Minimum building setback adjacent to public or private street(s):

- From thoroughfares, arterials and collectors: 30 ft.
  - Local streets: 20 ft.
- Preliminary Plat Approval

If the applicant chose to use Cluster Development as shown in this section, applicant shall submit the following:

- A preliminary plat for the traditional lot-layout using the underlaying zoning shall be submitted.
- A preliminary plat showing the cluster lot-layout using the overlay standards shall be submitted
- The number of lots shall be the same for both traditional lot-layout and cluster lot-layout.
- B. Road Specifications all roads shall be built in accordance with Chapter 14. In the event of a conflict, the provisions of this section shall be controlled. The design of the streets must be designed as noted below with the approval of the City Engineer.
  - Minimal amount of cul-de-sac streets by providing more than one entrance to the to the development and interconnect streets as much as possible.
  - b. Cul-de-sac streets must minimize the amount of impervious surface by limiting the internal radius to thirty (35) feet and the width of the paved lane to sixteen (16) feet. Use grass and vegetation for the inner circle of turnarounds, rather than paving the whole area. Declare the HOA responsible for the maintenance of the grassy area in the neighborhood bylaws.
  - Omit curbs where possible.
  - d. As an alternative to curbs and gutters, allow run off from roofs and pavements to pass immediately through grass swales or infiltration basins. Use plant materials that will absorb rainwater and act as a natural filter to oil and pollution.
  - Provide marked, paved paths for non-vehicular traffic with in the development and connecting neighboring residential and commercial areas.
- C. Buffer Requirements. An exterior boundary buffer is required (per community/subdivision). The land area designated to the exterior buffer may be used as part of the required greenspace. The buffer area shall not be included as part of any platted residential lot within the community/subdivision.

Lots less than 10,000 sq. ft. 25 ft Lots between 10,000-15,000 sq. ft. 30 ft. Lots greater than 15,000 sq. ft. 50 ft.

D. Trails. Trails may be constructed within the buffer. The maximum width is eight (8) feet and must be located within the first twenty-five (25) percent of the buffer furthest from the exterior boundary line.

Sec. 3.4.9.1 - Non- residential zoning district dimensional requirements.

All non-residential districts shall be developed in accordance with the regulations for the Neighborhood Shopping (NS) District.

Sec. 3.4.9.1.a Design Standards

Buildings. New commercial buildings and renovations shall conform to the guidelines

<u>Rooftop Mechanical</u> features shall be set at least ten (10) feet from the edges of roofs and screened vertically from view through use of parapet walls or similar features. Additionally, all such features greater than five (5) feet in height shall be set at least twenty (20) feet behind front building facades.

#### Sec. 3.4.9.2 - Height limitation.

- A. Except as provided in section 5.2.5, and in subsection B., no building or structure within the Arabia Mountain Natural Resource Protection Overlay District shall exceed a height of thirty-five (35) feet, all other requirements of this chapter notwithstanding.
- B. If the placement of a telecommunications tower or antenna within this overlay district in excess of thirty-five (35) feet in height is mandated by federal law, said tower or antenna, in addition to meeting all other standards and criteria applicable thereto, shall meet the following design requirements:
- No portion of any such tower or antenna shall extend a distance of more than ten (10) feet above the top of the tree canopy existing on the lot upon which the tower or antenna is placed. If no tree canopy exists on said lot, then no portion of such tower or antenna shall extend a distance of more than ten (10) feet above the top of the tree canopy closest to such tower or antenna.
- 2. All portions of a tower or antenna that extend above the top of the existing mature tree canopy pursuant to subsection B.1., shall consist of an alternative tower structure that is designed and colored in a way that blends said tower or antenna with the closest tree canopy to a degree that renders said tower or antenna indistinguishable from said tree canopy at a distance of two hundred (200) feet measured horizontally from said tower or antenna.

Sec. 3.4.10. - Tree removal and replacement.

No trees other than dead, dangerous or diseased trees shall be removed from any lot except within areas of permissible grading as provided in section 3.4.8 above. Removal of trees should be certified by an arborist and/or by city permit.

No Clear cutting or mass grading is allowed with Arabia Mountain Conservation Overlay District.

Sec. 3.4.11. - Protection of steep slopes.

No lot or portion of a lot having a grade in excess of fifteen (15) percent shall be altered.

ec. 3.4.12. - Driveways.

The director of planning is authorized to approve shared driveways for two (2) or more dwellings within the Arabia Mountain Natural Resource Protection Overlay District in order to minimize lot coverage and tree removal within the district.

Sec. 3.4.13. - Recording of conservation easements.

Item III. e.

Sec. 3.4.8. - Clearing and grading of lots.

No individual lot shall be cleared and graded to an extent exceeding thirty-five (35) percent of the net lot area. Said limitation is intended to permit twenty-five (25) percent lot coverage as allowed in section 3.4.7 above, and to permit appropriate slopes from the remaining natural land contours to the finished site grades.

# Recommended 27-3.4 – Division 4 – Arabia Mountain Conservation Overlay District



### What changed?

- ▶ Implemented additional regulations in Sec. 3.4.8. Clearing and grading of lots, "No individual lot shall be cleared and graded to an extent exceeding thirty-five (35) percent
- ▶ Implemented additional regulations in Sec. 3.4.9. Development Standards, "Seven thousand five hundred (7,500) square feet, except that each lot on the periphery of the entire development (all sides) is at least ten thousand (10,000) square feet."
- ▶ Implemented regulations in Sec. 3.4.9. Development Standards for Preliminary Plat Approval.
- ▶ Implemented additional regulations in Sec. 3.4.10. Tree removal and replacement, "No Clear cutting or mass grading is allowed with Arabia Mountain Conservation Overlay District."



#### CITY COUNCIL AGENDA ITEM

SUBJECT: TMOD-23	EW BUSINESS		
AGENDA SECTION: (che	eck all that apply)		
<b>☑ PRESENTATION</b> □	☐ PUBLIC HEARING	☐ CONSENT AGENDA	☐ OLD BUSINESS
□ NEW BUSINESS □	☐ OTHER, PLEASE STA	ATE:	
CATEGORY: (check all th	hat apply)		
⊠ ORDINANCE □ RESO	OLUTION   CONTRA	CT   POLICY   STATE	US REPORT
☐ OTHER, PLEASE STA	ATE:		
ACTION REQUESTED:	☐ DECISION ☒ DISCU	JSSION, □ REVIEW, or □	UPDATE ONLY
Previously Heard Date(s):	Monday, March 13, 2023	3 & April 10, 2023	
Current Work Session: M	Ionday, June 12, 2023		
<b>Current Council Meeting:</b>	:		
	G' 1 4 G ' PI		

**SUBMITTED BY:** Tre'Jon Singletary, Senior Planner

PRESENTER: Ray White, Planning and Zoning Director

**PURPOSE:** Amendment to Stonecrest Zoning Ordinance, Chapter 27, Article 4, revising the supplemental use provisions, Article 6, Parking and Article 9, Definitions/Maps regarding Public Storages.

**FACTS:** CPIM was May 11, 2023. Planning Commission is June 6, 2023. There are five (5) current self-storages within the City of Stonecrest. The current Zoning Ordinance classifies Public-Storage as mini warehouses. The staff is proposing a change in definition, supplemental regulations, and parking requirements.

**OPTIONS:** Discussion only

**RECOMMENDED ACTION:** Approval

#### **ATTACHMENTS:**

(1) Attachment 1 - Staff's Report



#### CITY COUNCIL AGENDA ITEM

- (2) Attachment 2 Existing Self-Storage Within Stonecrest
- (3) Attachment 3 Staff's Presentation
- (4) Attachment 4 -
- (5) Attachment 5 -

Raymond White Director Planning and Zoning Department



Matthew
Williams
Deputy Director
Planning and
Zoning
Department

**TO:** Mayor and Council

**FROM:** Planning and Zoning Department

SUBJECT: TMOD-23-003

**ADDRESS**: City-Wide

WORK SESSION DATE: June 12, 2023

**Summary:** Amendment to Stonecrest Zoning Ordinance, Chapter 27, Article 4, revising the supplemental use provisions, Article 6, Parking and Article 9, Definitions/Maps regarding Public Storages.

**STAFF RECOMMENDATION: APPROVAL** 



Planning and Zoning Department

#### **FACTS & ISSUES**

- CPIM
  - May 11, 2023
- Planning Commission
  - June 6, 2023
- There are five (5) current self-storages within the City of Stonecrest
- The current Zoning Ordinance classifies Public-Storage as mini warehouses.
- The staff is proposing a change in definition, supplemental regulations, and parking requirements.

#### **Attachment(s) Included:**

- Revisions to the Zoning Ordinance regarding Self-Storage Facilities
- Existing self-storage facilities within the City of Stonecrest



Planning and Zoning Department

### TMOD-23-003 STONECREST ZONING ORDINANCE UPDATE

**Revision to the Zoning Ordinance, Chapter 27** 

Sec. 3.1.6. – Overlay Use Table.



#### Planning and Zoning Department

				7	Table 3	3.1 Ov	erlay Use				
Land Use	S	tone	crest	Area	Overl	ay	Inter	state 20 Co Overlay*	rridor	Arabia Mountain	
"Key: P—Permitted use Pa—Permitted as an accessory Use SA— Special administrative permit required SP—Special Land Use Permit (SLUP) required X—Prohibited Use  * Note: Uses permitted in Tiers 5 and 6 of the Stonecrest Area Overlay and the Arabia Mountain Conservation Overlay are determined by the underlying zoning district, though the Overlay takes precedence"	T1	T2	ТЗ	T4	T5*	T6*	n Mixed Use Development	n Mixed Use Development	n Mixed Use Development	Conservation Overlay*	See Section 4.2

	=						Ś	
INDUSTRIAL								
Alcohol or alcoholic beverage manufacturing								
Alternative energy production	SP	SP	SP					
Automobile/truck manufacturing								
Brick, clay, tile, or concrete products terra cotta manufacturing								
Building materials or lumber supply establishment	P	P	P	P				
Cement, lime, gypsum, or plaster of Paris manufacturing								
Compressed gas fuel station	SP	SP	SP	P				
Chemical manufacture, organic or inorganic								
Contractor, general (See also Building or Construction Office)	P	P	P	P				<b>√</b>
Contractor, heavy construction, outside storage	P	P	P	P			X	
Contractor, special trade	P	P	P	P				
Crematoriums	SP	SP	X	X	X		X	
Distillation of bones or glue manufacture								
Dry cleaning plant			P					
Dye works								
Explosive manufacture or storage								
Fabricated metal manufacture								



TMOD-23-003 Planning and Zoning Department Fat rendering or fertilizer manufacture Fuel dealers, manufactures or wholesalers P General aviation airport P Heavy equipment repair service or trade P P P P X X X Ice manufacturing plant P Incidental retail sales of goods produced or Pa processed on the premises Incineration of garbage or refuse when conducted within an enclosed plant Industrial, heavy Industrial, light P Intermodal freight terminal, bus or rail freight or passenger terminal, or truck terminal Leather manufacturing or processing Light malt beverage manufacturer (See also Pa Pa P Pa Brewpub) Light manufacturing P √ Manufacturing, heavy Manufacturing operations not housed within a Mines or mining operations, quarries, asphalt plants, gravel pits or soil pits Outdoor storage, industrial X X X X X X X X Paper or pulp manufacture Petroleum or inflammable liquids production, refining Radioactive materials: utilization, manufacture, processing or emission Railroad car classification yards or team truck P vards Recovered materials facility wholly within a P Recovered materials processing wholly within a P building Recycling collection Pa Pa Pa Pa Recycling plant P Repair/manufacture of clocks, watches, toys, P electrical appliances, electronic, light sheet Research, experimental or testing laboratories P Rubber or plastics manufacture P Salvage yard (Junkyard) X X X X X X X X X Self-Storage (mini or multi) Solid waste: general disposal, landfill, private X industry disposal, handling facility, thermal treatment technology or hazardous/toxic

TMOD-23-003 Planning and Zoning Department materials including radioactive materials Smelting: copper, iron, zinc, or ore Storage yard, except vehicle Storage yard for damaged or confiscated vehicles X X X X Sugar refineries X X Tire retreading and recapping X X X X X X X Towing or wreckage service Transportation equipment storage or X  $\checkmark$ maintenance (vehicle) Truck stop or terminal X Vehicle storage yard X Warehousing or Storage P P P X

#### **Sec. 4.1.3. – Use Table.**

		EY: ] ι - Ρο					use acc	essc	ory u	ıse	De	- Sp velo - Sp	рm	ent	Dir	ect	or		-			m C	omr	nun	ity
Use	R E	R L G	R - 1 0 0	R - 8 5	-	-	R S M	M R - 1	M R - 2	H R - 1 , 2	M H P	R N C	OI	O I T	N S	C - 1	C . 2	O	M	M - 2	M U 1	M U - 2	M U - 3	M U - 4 , 5	Se e Se cti o n 4. 2
Alcoho	TR	<u>IAI</u>																	P	P					
l or alcoho lic bevera																									

TMOD-	23-0	003				-	-G	E 0	R G	1	A —	I	Plar	nir	ıg a	nd	Zon	ing	Dep	artn	nent
ge manuf acturi ng																					
Altern ative energy produ ction														S P	P	P					
Autom obile/t ruck manuf acturi ng																P					
Brick, clay, tile, or concre te produ cts terra cotta manuf acturi ng																P					
Buildi ng materi als or lumbe r supply establi shmen t													P		P						
Ceme nt, lime, gypsu m, or plaster																P					

TMOD-2	23-0	003				_	-G	0	R G	1	A —	I	Plar	nin	ıg a	nd	Zon	ing	Dep	artn	nent
of Paris manuf acturi ng																					
Compr essed gas fuel station													S P		P	P					
Chemi cal manuf acture, organi c or inorga nic																P					
Contra ctor, genera l (See also Buildi ng or Construction Office)													P		P	P		P	P		<b>&gt;</b>
Contra ctor, heavy constr uction, outsid e storag e													P		P	P					<b>√</b>
Contra ctor, special trade													P		P	P					
Crema										S P		S P	S P		P	P					✓

TMOD-	23-0	003				G	0	RG	1	Α —	F	Plar	nin	ıg a	nd	Zon	ing	Dep	artn	nent
torium																				
S																				
Fabric ated metal manuf acture, no EDP permit required														P	P					
Fabric ated metal manuf acture, EPD permit requir ed															S P					
Fuel dealer s, or wholes alers														P	P					
Gener al aviatio n airport														S P	S P					<b>✓</b>
Heavy equip ment repair service or trade												P		P						
Ice manuf acturi ng plant														P	P					
•														P	P					

TMOD-2	23-0	03				_	-G	E O	R G	1	A —	_	I	Plar	nir	ıg a	nd	Zon	ing	Dep	artn	nent
Incide ntal retail sales of																a	a					
goods produ ced or proces																						
sed on the premis es																						
Indust rial, heavy																	P					
Indust rial, light																P	P					
Inter modal freight termin al, bus or rail freight or passen ger termin al, or truck termin al																	P					
Leathe r manuf acturi ng or proces sing																	P					
Light malt bevera												P a	P a	P a		P	P	P a	P a	P a	P a	

TMOD-2	23-00	3				-G	E O	R G	1	A —	1	Plar	nnir	ıg a	nd	Zon	ing	Dep	artn	nent
ge manuf acture r (See also Brewp ub)																				
Light manuf acturi ng														P	P					
Manuf acturi ng, heavy															P					<b>√</b>
Manuf acturi ng operat ions not house d within a buildi ng															P					✓
Mines or minin g operat ions, quarri es, gravel pits or soil pits															P					√
Mines or minin g operat														S P	S P					

TMOD-	23-	003				G	E O	R G	1	Α —		1	Plar	nnir	ıg a	nd	Zon	ing	Dep	artn	nent
ions, Asphal t plant																		.,	•		
Outdo or storag e, indust rial															P	P					✓
Railro ad car classifi cation yards or team truck yards															P	P					✓ 
Recov ered materi als facility wholly within a buildi ng															P	P					<b>&gt;</b>
Recov ered materi als proces sing wholly within a buildi ng															P	P					✓
Recycl ing collect ion									P a		P a	P a	P a		P	P					

TMOD-	23-0	003				_	-G	0	R G	1	A —	F	Plar	nin	ıg a	nd	Zon	ing l	Depa	artm	<u>ient</u>
Recycl ing plant															P	P			•		
Repair /manu factur e of clocks, watch es, toys, electri cal applia nces, electro nic															P	P					
Resear ch, experi menta l or testing labora tories															P	P					
Salvag e yard (Junk yard)																P					✓
Self- Storage , Mini										S P				S P	S P	S P					<b>√</b>
Self- Storage , Multi															S P	S P					<b>√</b>
Solid waste: genera l dispos al, privat e indust																P					<b>√</b>

TO LOD						-	G	E O	PG		_			<b>-</b> 1			1	7		ь		
TMOD-	23-0	003	1	_			- 0	. 0	K G	502/02	~ -	_	1	Plar	ınır	ıg a	na	Zon	ıng	Dep	artn	nent
ry dispos al, handli ng facility																						
Storag e yard, except vehicl e																	P					✓
Storag e yard for damag ed or confis cated vehicl es																	P					✓ 
Towin g or wreck age service																P	P					
Trans portati on equip ment manuf acture																	P					
Trans portati on equip ment storag e or maint enanc e																P	P					✓ 



TMOD-23-003	-GEORGIA-	Planning and Zoning Department
(vehicl e)		
Truck stop or termin al		P P
Vehicl e storag e yard		
Wareh ousing or Storag e		P P P

Sec. 4.2.65. - Self-Storage, Mini

Mini self-storages shall meet the following requirements:

- A. Maximum of one (1) level/story
- B. Requires a Special Land Use Permit
- C. The storage facility shall be climate-controlled; no outside storage is allowed.
- D. All buildings must have windows or architectural treatments that appear as windows.
- E. Lot must be a minimum of one (1) acre.
- F. At least 75 percent of the total on-site storage space shall be contained in individual enclosed stalls containing no more than 500 square feet each and being no more than ten feet high.
- G. No activities other than the dead storage or transfer of nonvolatile goods or



Planning and Zoning Department

leasing of storage space is allowed. Prohibited uses include but are not limited to miscellaneous sales; fabrication or repair of vehicles, equipment, or other goods; transfer-storage business based on site; residential uses, or any use which creates a nuisance due to noise, odor, dust, light, or electrical interference.

- H. An on-site manager shall be required and shall be responsible for the operation of the facility in conformance with the conditions of approval.
- I. Provide a minimum six-foot high, 100 percent opaque solid wooden fence or masonry wall along the entire length (except for approved access crossings) of all property lines. Said fence/wall shall be located outside of any public right-of-way and interior to any required landscape strips or buffers.
- J. A new or expanded self-storage facility shall be located a minimum of 1,500 feet from the boundary of any other self-storage facility (mini or multi).

#### Sec. 4.2.66. – Self-Storage, Multi

Multi self-storages shall meet the following requirements:

- A. Minimum of two (2) levels/stories; maximum of four (4) levels/stories.
- B. Requires a Special Land Use Permit
- C. The storage facility shall be climate-controlled; no outside storage is allowed.
- D. All buildings must have windows or architectural treatments that appear as windows.
- E. Lot must be a minimum of one (1) acre.
- F. No activities other than the dead storage or transfer of nonvolatile goods or leasing of storage space are allowed. Prohibited uses include but are not limited to miscellaneous sales; fabrication or repair of vehicles, equipment, or other goods; transfer-storage business based on site; residential uses, or any use which creates a nuisance due to noise, odor, dust, light, or electrical



#### Planning and Zoning Department

#### interference.

- G. No outside storage shall be allowed.
- H. A new or expanded self-storage facility shall be located a minimum of 1,500 feet from the boundary of any other self-storage facility (mini or multi).

#### Sec. 6.1.4. – Off-street Parking Ratios.

**Table 6.2. Off-street Parking Ratios** 

Minimum and Maximum Parking Spaces										
Use	Minimum Parking Spaces Required	Maximum Parking								
		Spaces Allowed								
Residential										
Detached single-family	Two spaces per dwelling	Four spaces per dwelling								
dwelling	unit.	unit.								
Two-family and three-	One space per dwelling	Four spaces per dwelling								
family dwellings	unit.	unit.								
Detached single-family	Two spaces per dwelling	Four spaces per dwelling								
condominium	unit.	unit.								
Attached single-family	1½ spaces per dwelling	Three spaces per dwelling								
dwelling	unit, plus one-quarter	unit, plus one-quarter								

TMOD-23-003 PLANNING COMMISSION JUNE 6, 2023

PREPARED BY: TRE'JON SINGLETARY



TMOD-23-003	-GEORGIA-	Planning and Zoning Department
-------------	-----------	--------------------------------

WESTERSTED LOW & POLICY ASSAULT	Planning and Zoning Department
	space per dwelling unit to
	accommodate guest
	parking.
1½ spaces per dwelling	Three spaces per dwelling
unit, not including garage,	unit, not including garage,
plus one-quarter space per	plus one-quarter space per
	dwelling unit to
	accommodate guest
	parking.
	Three spaces for every
	dwelling unit.
Two spaces per mobile	Four spaces per mobile
home lot.	home lot.
One-half space per	One space per dwelling
	unit.
One space per bed.	1 <sup>1</sup> / <sub>4</sub> spaces per bed.
One space per four beds.	One space per 1½ beds.
One-half space per	Two spaces per dwelling
	unit, plus one-quarter
	space per dwelling unit to
	accommodate guest
	parking.
	One space per dwelling
v	unit.
-	Four spaces
One space for every 3 beds.	One space for every 2 beds.
Two spaces.	Four spaces.
Two spaces.	Four spaces.
One-half space for each	Three-quarters space for
employee and resident.	each employee and
	resident.
Two spaces per unit.	Four spaces per unit.
One parking space for each	One parking space for each
fleet vehicle plus one-half	fleet vehicle plus three-
space for each	quarter space for each
administrative or service	administrative or service
<b>1</b>	employee.
employee.	·
One space for each 400	One space for each 300
One space for each 400 square feet of floor area.	One space for each 300 square feet of floor area.
One space for each 400 square feet of floor area. One space for each 400	One space for each 300 square feet of floor area. One space for each 200
One space for each 400 square feet of floor area.	One space for each 300 square feet of floor area.
	space per dwelling unit to accommodate guest parking.  1½ spaces per dwelling unit, not including garage, plus one-quarter space per dwelling unit to accommodate guest parking.  1½ spaces for every dwelling unit.  Two spaces per mobile home lot.  One-half space per dwelling unit.  One space per four beds.  One-half space per dwelling unit, plus one-quarter space per dwelling unit to accommodate guest parking.  One-half space per dwelling unit to accommodate guest parking.  One-half space per dwelling unit.  Two spaces.  One space for every 3 beds.  Two spaces.  One-half space for each employee and resident.  Two spaces per unit.



TMOD-23-003 —G E O R G I A — Planning and Zoning Department

TMOD-23-003		Planning and Zoning Department
	square feet of floor area	square feet of floor area.
Hospital and similar institutional use	One space per three beds.	No maximum.
Nursing care facility, nursing or convalescent home, and similar institutional use	One-quarter space per bed	One-half space per bed
Kindergarten	One space per 300 square feet of floor area.	One space per 200 square feet of floor area.
Places of assembly with fixed seating, including places of worship, movie theaters, stadiums, auditoriums, live performance theaters, conference centers and cultural facilities	One space for each four seats in the largest assembly room.	One space for each two seats in the largest assembly room.
Places of Assembly without fixed seating, including conference centers, gymnasiums, Place of Worship, libraries, museums, cultural facilities and art galleries	One space for each 40 square feet of floor space in the largest assembly room.	One space for each 20 square feet of floor space in the largest assembly room.
Private elementary and middle school	1½ spaces for each classroom.	Two spaces for each classroom, plus one space for each 50 square feet in largest assembly room.
Private high school	Three spaces for each classroom.	Five spaces for each classroom, plus one space for each 50 square feet in largest assembly room.
Colleges, including trade, vocational, and commercial vocational schools	Ten spaces per classroom, plus 2½ spaces for each 1,000 square feet of floor area in the library or assembly area.	No maximum.
Recreational		
Athletic Field	20 spaces per field.	60 spaces per field.
Bowling alley	Four spaces for each alley.	Five spaces for each alley.
Driving range	One space per tee	1½ spaces per tee
Miniature Golf	12 spaces	20 spaces
Noncommercial club, lodge, or fraternal or social organization (other than fraternity and	One space for each 200 square feet of floor area.	One space for each 100 square feet of floor area.



TMOD-23-003 —G E O R G I A — Planning and Zoning Department

TMOD-23-003	-GEORGIA-	Planning and Zoning Department
sorority houses)		
Public or private swimming pool, neighborhood recreation club/subdivision clubhouse and amenities (recreation and meeting rooms, swimming, and playground), or similar use Public or private golf	One space per 10 homes.  15 spaces per nine holes.	One space per five homes.  30 spaces per nine holes.
course	15 spaces per finie notes.	30 spaces per fille flores.
Indoor recreational facilities, not including bowling alley, swimming pool, tennis courts, or neighborhood recreation centers	One space for each 300 square feet of floor area.	One space for each 125 square feet of floor area.
Special events facilities	One space for each 200 square feet of space used for such activity.	One space for each 100 square feet of space used for such activity.
Temporary outdoor social, religious, seasonal, entertainment or recreation activity	One space for each 300 square feet of land devoted to such use; or where such use is conducted within a tent one space for each 300 square feet of area within the tent enclosure.	One space for each 200 square feet of land devoted to such use; or where such use is conducted within a tent one space for each 200 square feet of area within the tent enclosure.
Public or private tennis courts	Three spaces per court.	Four spaces per court.
Outdoor recreational uses, waterparks, amusement parks  Commercial	One space for each 3,000 square feet of gross site area.	One space for each 1,000 square feet of gross site area.
Adult daycare center	Two spages	Four spaces
Automobile repair garage, minor repair, and maintenance establishments	Two spaces One space for each 400 square feet of floor space.	Four spaces One space for each 150 square feet of floor space.
Automobile service station	Two spaces for each service bay, with minimum of ten spaces required.	Three spaces for each service bay, with maximum of 15 spaces required.
Bed and breakfast inn	One space for the owner- operator plus one per guest bedroom.	Two spaces for the owner- operator plus one per guest bedroom.
Car wash	Two stacking spaces for	Three stacking spaces for



TMOD-23-003 —G E O R G I A — Planning and Zoning Department

TMOD-23-003		Planning and Zoning Department
	each car wash lane plus	each car wash lane plus
	two drying spaces per lane.	three drying spaces per
		lane.
<b>Convenience Store without</b>	Three spaces for each	Four spaces for each 1,000
gas pumps	1,000 square feet of floor	square feet of floor area.
	area.	^
Convenience Store with	One space per 500 square	One space per 150 square
gas pumps	feet of floor area	feet of floor area.
Grocery Store	One space per 500 square	One space per 200 square
	feet of floor area.	feet of floor area.
Hotel or motel	One space per lodging	12/10spaces per lodging
	unit, plus one space per	unit, plus one space per
	each 150 square feet of	each 100 square feet of
	banquet, assembly, or	banquet, assembly, or
	meeting area.	meeting area.
Laboratory, research	One space for each 1,000	One space for each 300
facility	square feet of floor area	square feet of floor area
Office, Professional	One space for each 500	One space for each 250
Office, i rolessional	square feet of floor area.	square feet of floor area.
Offices, Doctor and Dentist	One space for each 500	One space for each 200
Offices, Doctor and Dentist	square feet of floor area.	square feet of floor area.
Dostovnout with goating	One space for each 150	-
Restaurant with seating for patrons (with or	square feet of floor area,	One space for each 75 square feet of floor area,
without drive-through)	but not less than ten	but not less than ten
without drive-through)	spaces.	spaces.
Loto Night Establishment	_	_
Late Night Establishment	One space for each 300 square feet of floor area	One space for each 150 square feet of floor area
	with a minimum of ten	with a minimum of ten
	spaces.	spaces.
Nielstelijk	_	-
Nightclub	One space for each 300 square feet of floor area,	One space for each 150 square feet of floor are,
	but not less than ten	but not less than ten
Doctorment duive there-	One space for each and	Spaces.
Restaurant, drive-through,	One space for each 250 square feet of floor area.	One space for each 150
without seating area for	square feet of floor area.	square feet of floor area.
Pastament where	One speed for each see	One speed for each 1==
Restaurant where	One space for each 300	One space for each 175
accessory to hotel or motel	square feet of floor area,	square feet of floor area,
	but not less than ten	but not less than ten
Date! and an in the	spaces.	spaces.
Retail and personal service	Three spaces for each	Four spaces for each 1,000
uses accessory to high-rise	1,000 square feet of floor	square feet of floor area.
apartment building or high-rise office building	area.	
Retail uses, personal	One space for each 500	One space for each 200
service uses, and other	square feet of floor area.	square feet of floor area.
commercial and general		
<b>_</b>		- J



including Convenience Stores or Grocery Stores or other uses described more particularly herein		
Sexually Oriented Businesses	One parking space for each 400 square feet of floor area in the building.	One parking space for each 25 square feet of floor area in the building.
Storage facilities (mini- warehouse)	One space for each 8,000 square feet of floor area	One space for each 5,000 square feet of floor area.
Industrial		
Heavy and light industrial, manufacturing, and commercial establishments not involving retail sales	One space for each 2,000 square feet of floor area.	One space for each 1,300 square feet of floor area.
Storage Facilities (mini or multi)	One space for each 20- storage unit	No maximum
Warehouse, distribution	One space for each 2,500	One space for each 500

square feet of floor area.

One space for each 500

square feet of floor area

One space for each 200

plus one space for each

storage area.

square feet of floor area

devoted to sales or display,

2,000 square feet of gross

#### Sec. 9.1.3. – Defined terms.

Wholesale membership

establishments, offices in

showrooms, and similar

Wholesale trade

establishments,

conjunction with

distribution

club

uses

TMOD-23-003

Self-Storage (mini or multi) means a building or group of buildings in a controlled-access and secured compound that contains vary sizes of individual, compartmentalized and controlled-access stalls or lockers for the storage of customers' goods or wares, and shall be climate-controlled. Noting or pertaining to a warehouse or other facility that rents units to people for storing personal possessions.

Planning and Zoning Department

square feet of floor area.

One space for each 200

One space for each 150

square feet of floor area.

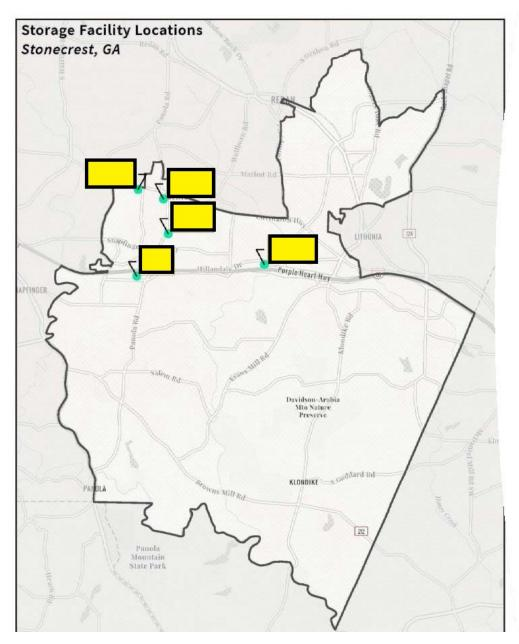
square feet of floor area

plus one space for each

storage area.

devoted to sales or display,

1,500 square feet of gross



# Existing Self-Storage Within Stonecrest

Railroad car classification yards or team truck yards			P								<b>√</b>
Recovered materials facility wholly within a building			P								✓
Recovered materials processing wholly within a building			P								✓
Recycling collection	Pa	Pa	Pa	Pa		П					
Recycling plant			P			П					
Repair/manufacture of clocks, watches, toys, electrical appliances, electronic, light sheet			P								
Research, experimental or testing laboratories			P			П					
Rubber or plastics manufacture			P			П					
Salvage yard (Junkyard)	X	X	X	X	X		Χ	X	X	X	<b>√</b>
Self-Storage (mini or multi)	X	X	X	X	X		X	X	X	X	<b>√</b>
Solid waste: general disposal, landfill, private industry disposal, handling facility, thermal treatment technology or hazardous/toxic										X	✓

				1	able 3	3.1 Ov	erlay Use				L
Land Use	S	tone	crest	Area	Overl	ay	Inters	state 20 Co Overlay*	Arabia Mountain		
"Key: P—Permitted use Pa—Permitted as an	T1	T2	Т3	T4	T5*	T6*	T1	T2	T3	Conservation Overlay*	
accessory Use SA—											
Special administrative											
permit <u>required</u> SP—Special Land Use											
Permit (SLUP) required											
X—Prohibited Use											
* Note: Uses permitted in											
Tiers 5 and 6 of the											
Stonecrest Area Overlay and the Arabia Mountain											
Conservation Overlay are											
determined by the											
underlying zoning							, <sub>4</sub> , <sub>4</sub>	a. +	, <sub>+</sub>		1.2
district, though the							Use	Use	Use		7 UC
Overlay takes							In Mixed Use Development	In Mixed Use Development	In Mixed Use Development		see Section 4.2
precedence"							M.	Z Se	M Mi		e S
		l		l	l		ے ا	ے ت	ے ا		, Š

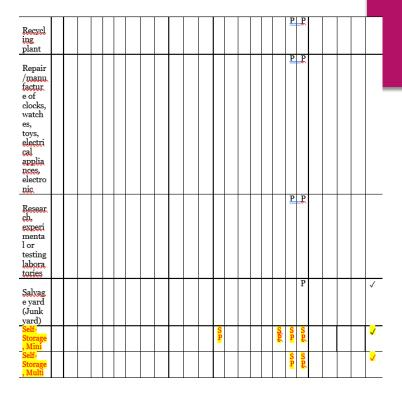
### Recommended Sec. 3.1.6. Overlay Use Table

### What changed?

Prohibited Self-Storages within all overlay districts

Item III. f.

	KEY: P - Permitted use Pa - Permitted as an accessory use									De	- Sp velo - Sp	pm	ent	Dir	ect	or		_			m C	omr	nun	ity	
Use	R	R	R	R	R	R	R	M	M	H	М	R	0	Ō	N	C	С	O	M	M	М	M	M	M	Se
	E	L	-	-	-	-	S	R	R	R	H	N	I	I	S	-	-	D		-	U	U	U	U	e
		G	1	8	7	6	M	-	-	-	P	C		T		1	2			2	-	-	-	-	Se
			0	5	5	0		1	2	1											1	2	3	4	cti
			0							٠,														٠, ١	o
										2														5	$\mathbf{n}$
										,															4.
			l							2														. 1	2



### Recommended Sec. 4.1.3. – Use Table.

### What changed?

- Permits Self-Storages, Mini with a Special Land Use Permit (SLUP) in the following zoning districts:
  - OI (Office Institutional)
  - OD (Office Distribution)
  - M (Light Industrial)
  - ► M2 (Heavy Industrial)
- Permits Self-Storages, Multi with a Special Land Use Permit (SLUP) in the following zoning districts:
  - M (Light Industrial)
  - M2 (Heavy Industrial)

#### Sec. 4.2.65. - Self-Storage, Mini

Mini self-storages shall meet the following requirements:

- A. Maximum of one (1) level/story
- B. Requires a Special Land Use Permit
- C. The storage facility shall be climate-controlled; no outside storage is allowed.
- D. All buildings must have windows or architectural treatments that appear as windows.
- E. Lot must be a minimum of one (1) acre.
- F. At least 75 percent of the total on-site storage space shall be contained in individual enclosed stalls containing no more than 500 square feet each and being no more than ten feet high.
- G. No activities other than the dead storage or transfer of nonvolatile goods or

leasing of storage space is allowed. Prohibited uses include but are not limited to miscellaneous sales; fabrication or repair of vehicles, equipment, or other goods; transfer-storage business based on site; residential uses, or any use which creates a nuisance due to noise, odor, dust, light, or electrical interference.

- H. An on-site manager shall be required and shall be responsible for the operation of the facility in conformance with the conditions of approval.
- I. Provide a minimum six-foot high, 100 percent opaque solid wooden fence or masonry wall along the entire length (except for approved access crossings) of all property lines. Said fence/wall shall be located outside of any public rightof-way and interior to any required landscape strips or buffers.
- J. A new or expanded self-storage facility shall be located a minimum of 1,500 feet from the boundary of any other self-storage facility (mini or multi).

### Recommended Sec. 4.2.65. – Self-Storage, Mini

### What changed?

► Add supplemental regulations for Self-Storages, Mini

#### Sec. 4.2.66. - Self-Storage, Multi

Multi self-storages shall meet the following requirements:

- A. Minimum of two (2) levels/stories; maximum of four (4) levels/stories.
- B. Requires a Special Land Use Permit
- C. The storage facility shall be climate-controlled; no outside storage is allowed.
- D. All buildings must have windows or architectural treatments that appear as windows.
- E. Lot must be a minimum of one (1) acre.
- F. No activities other than the dead storage or transfer of nonvolatile goods or leasing of storage space are allowed. Prohibited uses include but are not limited to miscellaneous sales; fabrication or repair of vehicles, equipment, or other goods; transfer-storage business based on site; residential uses, or any use which creates a nuisance due to noise, odor, dust, light, or electrical

interference.

- G. No outside storage shall be allowed.
- H. A new or expanded self-storage facility shall be located a minimum of 1,500 feet from the boundary of any other self-storage facility (mini or multi).

## Recommended Sec. 4.2.66. – Self-Storage, Multi

### What changed?

▶ Add supplemental regulations for Self-Storages, Multi

business uses, but not including Convenience Stores or Grocery Stores or other uses described more particularly herein		
Sexually Oriented Businesses	One parking space for each 400 square feet of floor area in the building.	One parking space for each 25 square feet of floor area in the building.
Storage facilities (mini- warehouse)	One space for each 8,000 square feet of floor area	One space for each 5,000 square feet of floor area.
Industrial		
Heavy and light industrial, manufacturing, and commercial establishments not involving retail sales	One space for each 2,000 square feet of floor area.	One space for each 1,300 square feet of floor area.
Storage Facilities (mini <u>or multi)</u>	One space for each 20- storage unit	No maximum
Warehouse, distribution	One space for each 2,500 square feet of floor area.	One space for each 500 square feet of floor area.
Wholesale membership club	One space for each 500 square feet of floor area	One space for each 200 square feet of floor area.
Wholesale trade establishments, distribution establishments, offices in conjunction with showrooms, and similar uses	One space for each 200 square feet of floor area devoted to sales or display, plus one space for each 2,000 square feet of gross storage area.	One space for each 150 square feet of floor area devoted to sales or display, plus one space for each 1,500 square feet of gross storage area.

Recommended Sec. 6.1.4. – Offstreet Parking Ratios

# What changed?

- ▶ Add parking requirements for Self-Storages, Mini & Multi
  - Minimum
    - ▶ One (1) space for each 20 storage unit
  - Maximum
    - ▶ No maximum

## Sec. 9.1.3. - Defined terms.

Self-Storage (mini or multi) means a building or group of buildings in a controlledaccess and secured compound that contains vary sizes of individual, compartmentalized and controlled-access stalls or lockers for the storage of customers' goods or wares, and shall be climate-controlled. Noting or pertaining to a warehouse or other facility that rents units to people for storing personal possessions.

## Recommended Sec. 9.1.3. – Defined terms

# What changed?

▶ Implemented definition for self-storage (mini or multi)

Item III. g.



## CITY COUNCIL AGENDA ITEM

SUBJECT: TMOD-23-004 – Food Trucks, Mobile Vending/Food Carts
AGENDA SECTION: (check all that apply)  ☑ PRESENTATION ☐ PUBLIC HEARING ☐ CONSENT AGENDA ☐ OLD BUSINESS ☐ NEW BUSINESS ☐ OTHER, PLEASE STATE:
CATEGORY: (check all that apply)  ☑ ORDINANCE ☐ RESOLUTION ☐ CONTRACT ☐ POLICY ☐ STATUS REPORT ☐ OTHER, PLEASE STATE:
ACTION REQUESTED: ☐ DECISION ☒ DISCUSSION, ☐ REVIEW, or ☐ UPDATE ONLY
Previously Heard Date(s):  Current Work Session: Monday, June 12, 2023  Current Council Meeting:
SUBMITTED BY: Tre'Jon Singletary, Senior Planner  PRESENTER: Ray White, Planning and Zoning Director
<b>PURPOSE:</b> Amendment to Stonecrest Chapter 15 (Licenses, Permits and Miscellaneous Business Regulations), Article 19 (Mobile Food Vendors), Chapter 27 (Zoning Ordinance), Article 4 (Use Regulations), Article 9 (definitions/Maps) regarding Food Trucks, and Appendix A (Schedule of Fees).

**FACTS:** There are not Zoning Regulations for Food Truck with Zoning Ordinance. Current "Vending Operations Rules" exist in Chapter 15 (Licenses, Permits and Miscellaneous Business Regulations). Staff is proposing changes to the Stonecrest's Ordinance

**OPTIONS:** Discussion only

**RECOMMENDED ACTION:** Discussion Only

#### **ATTACHMENTS:**

(1) Attachment 1 - Staff Report

Raymond White Director Planning and Zoning Department



Matthew
Williams
Deputy Director
Planning and
Zoning
Department

**TO:** Mayor and Council

**FROM:** Planning and Zoning Department

SUBJECT: TMOD-23-004

**ADDRESS**: City-Wide

WORK SESSION DATE: June 12, 2023

**Summary:** Amendment to Stonecrest Chapter 15 (Licenses, Permits and Miscellaneous Business Regulations), Article 19 (Mobile Food Vendors), Chapter 27 (Zoning Ordinance), Article 4 (Use Regulations), and Article 9 (definitions/Maps) regarding Food Trucks.

STAFF RECOMMENDATION: Discussion Only



Planning and Zoning Department

## **FACTS & ISSUES**

- There are not existing Zoning Regulations for Food Truck with Zoning Ordinance
- Current "Vending Operations Rules" exist in Chapter 15 (Licenses, Permits and Miscellaneous Business Regulations)
- Staff is proposing changes to the Stonecrest's Ordinance

### **Attachment(s) Included:**

• Revisions to Stonecrest's Ordinance regarding Food Trucks



#### STONECREST ORDINANCE UPDATE

Revision to the Licenses, Permits and Miscellaneous Business Regulations, Chapter 15

**Article 19 – Mobile Food Vendors** 

**Division 1. – Generally** 

**Sec. 15.19.1. – Definitions.** 

Food truck means any motor vehicle used for vending of prepared food items to the public from designated food truck areas.

Food truck shall mean a business based in a motor vehicle or trailer with a mobile or full-service kitchen which temporarily establishes itself on an existing property to sell prepared, prepackaged or cooked food on-site and which meets all state and local regulations regarding food service and preparation.

Vending eart means a vending eart at which prepared food, prepared non-alcoholic beverages, pre-packaged food and non-alcoholic pre-packaged beverages may be offered for sale.

Vending/Food cart means a pushcart which is designed to be readily movable from which food items are dispensed.

Sec. 15.19.4. - Vending operational rules. Reserved

- (a) Hours of operation shall be between 7:00 a.m. and 6:00 p.m., or as previously approved by the City Manager or his designee in connection with a special event permit.
- (b) Any and all signage must comply with the City of Stonecrest Code of Ordinances, chapter 21.
- (e) Vendors may offer items permissible for sale only.
- (d) All vendors shall display their valid vending permits, photo identification card, and any required copies of licensing agreements at the valid vendor location.



Planning and Zoning Department

€ All vendors must maintain an auditable point-of-sale system to track and report on sales revenue and appropriate taxation in accordance with the requirements of section 15-19-3.

- (f) Vending operations may not obstruct vehicular traffic flow except for up to 15 minutes to load and unload vending carts and merchandise.
- (g) Vending operations, including, but not limited to, the display of merchandise and may not exceed the approved operating area.
- (h) Vending carts and/or food trucks shall not be left unattended or stored at any time in the operating area when vending is not taking place or during restricted hours of operation.
- (i) Vending carts and/or food trucks should not occupy more than one standard parking space.
- (j) Vending carts and/or food trucks shall not operate on vacant or undeveloped lots.
- (k) Vending earts and/or food trucks shall be located within 100 yards of the principal structure of the lot upon which it intends to vend.
- (1) Vending earts and/or food trucks are allowed to stay at any one place of operation for a maximum of four hours.
- (m) Vendors offering prepared food shall obtain the proper authorization and permits from the DeKalb County Board of Health or the comparable department of another municipality.
- (n) Vendors offering pre-packed food and prepackaged beverages shall obtain the proper authorization from the Georgia Department of Agriculture.

## Revision to the Zoning Ordinance, Chapter 27

**Article 4. – Use Regulations** 

Division 1. – Overview of Use Categories and Use Table

Sec. 4.1.3. – Use Table.

	KEY: P - Permitted use Pa - Permitted as an accessory use							SA - Special administrative permit from Community Development Director SP - Special land use permit (SLUP)																	
Use	RE	RLG	R- 100			R- 60	RSM	MR-	MR-	HR- 1,2,3	МНР	RNC	OI	OIT	NS	C- 1	C- 2	OD	M	M- 2	MU- 1	MU- 2	MU- 3	MU- 4,5	See Section 4.2
COMMERCIAL				•		•			•	•		•		•								·		!	<u> </u>
Recreation and Entertainment																									
Food Trucks, Mobile Vending/ Food Carts													SA			SA	SA	SA	SA	SA					<b>✓</b>

#### **Division 2. – Supplemental Use Regulations**

Sec. 4.2.67. - Food Trucks, Mobile Vending/Food Cart.

All Food Trucks shall comply with the following:

#### A. Permit.

- 1. All Food Trucks, Mobile Vending/Food Carts require a Special Administrative Permit to operate within the city.
- 2. The Food Truck, Mobile Vending/Food Cart Permit shall be valid for a period of one calendar year after issuance and applicable to the approved site only.
- 3. Any condition of zoning or provision of the Stonecrest and Dekalb County's zoning ordinance that prohibits a food truck use on a property shall supersede this section.



Planning and Zoning Department

4. Food Trucks, Mobile Vending/Food Carts shall maintain and display plainly all current city, Dekalb County, State of Georgia, and federal licenses and shall follow all laws of the state and county health departments, or any other applicable laws.

#### **B.** Permitted locations.

- 1. Allowable districts: OD, OI, C-1, C-2, M, M-2, and accessory to institutional uses, such as a place of worship or a school, or for the benefit of community interest; determined by Planning and Zoning Department.
- 2. Food Trucks, Mobile Vending/Food Carts shall be required to park on paved surfaces.

#### C. Restricted locations.

- 1. No Food Trucks, Mobile Vending/Food Carts shall be located within 250 feet of a residential structure(s).
- 2. All Food Trucks, Mobile Vending/Food Carts shall be located a minimum of 200 feet from any eating establishment and 100 feet from any retail store that sell food unless both the property owner(s) (as they appear on the current tax records of Dekalb County as retrieved by the County's Geographic Information System (GIS) or if the current ownership has recently changed and does not match the GIS record the applicant may provide a copy of the new deed as proof of ownership) and lease holder(s) of said eating establishment/retail store grant written notarized permission for the Food Trucks, Mobile Vending/Food Cart to be located closer than this minimum setback.
- 3. Food Trucks, Mobile Vending/Food Carts' vendors shall not be located within 25 feet of any right-of-way, entryway, curb-cut or driveway.
- 4. Sales near Schools. No person shall dispense any item, at any time, including food, from an ice cream truck parked or stopped within 500 feet of the property line of a school between 7:30 a.m. and 4:00 p.m. on regular school days; unless granted with written notarized permission from current school's Principal.

#### D. Hours of operation.

- 1. The hours of operation shall be between the hours of 7:00 a.m. to 8:00 p.m., Sunday through Thursday and between the hours of 7:00 a.m. to 10:00 p.m., Friday through Saturday.
- 2. Food Trucks, Mobile Vending/Food Carts shall not operate on any private property without the prior consent of the property owner(s). The applicant shall provide a notarized written permission statement of the property owner(s) as they appear on the current tax records of Dekalb County as retrieved by the County's Geographic Information System (GIS). If the current ownership has recently changed and does not match the GIS record the



Planning and Zoning Department

applicant may provide a copy of the new deed as proof of ownership. A 24-hour contact number of the property owner(s) shall be provided along with permit application.

#### E. Parking.

- 1. Food Trucks, Mobile Vending/Food Carts should not occupy more than two standard parking spaces.
- 2. No Food Truck, Mobile Vending/Food Cart shall be housed or stored within a residential zoning district.

#### F. Signage.

1. Any and all signage must comply with the City of Stonecrest Code of Ordinances, chapter 21.

#### G. Lighting/Noise.

1. Food Trucks, Mobile Vending/Food Carts shall not emit sounds, outcry, speaker, amplifier, or announcements.

#### H. Waste Disposal.

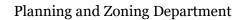
1. Food Trucks, Mobile Vending/Food Carts are responsible for the proper disposal of waste and trash associated with the operation. Food Trucks, Mobile Vending/Food Carts shall remove all generated waste and trash from their approved location at the end of each day or as needed to maintain the public health and safety. No liquid waste or grease is to be disposed of in tree pits, storm drains, sanitary sewers, onto the sidewalks, streets or other public or private space. A written waste management plan indicating plans for waste handling, sanitation, litter collection/prevention, recycling, and daily cleanup procedures shall be submitted with the Special Administrative Permit application.

#### **Article 9. – Definitions/Maps**

#### Sec. 9.1.3. - Defined terms.

Food truck means a business based in a motor vehicle or trailer with a mobile or full-service kitchen which temporarily establishes itself on an existing property to sell prepared, prepackaged or cooked food on-site and which meets all state and local regulations regarding food service and preparation.

*Vending* means vending activity as permitted on privately-owned commercial or industrial property under the jurisdiction of the City of Stonecrest and in specifically designated city-owned parks or property. Vending shall only be permitted in city-owned parks or property where such activity is associated with a special event and/or subject to regulation under a more specific permit.





Vending/Food cart means a pushcart which is designed to be readily movable from which food items are dispensed.

## **Revision to Appendix A – SCHEDULE OF FEES**

Stonecrest Planning and Zoning Fee Schedule									
	Temporary outdoor events	\$50.00 plus \$10.00 per day							
	Temporary outdoor sales, seasonal	\$50.00							
	Temporary Outdoor Retail Sales	\$50.00 plus \$10.00 per day							
Special Administrative Permit	Temporary or seasonal farmer's markets; Temporary produce stand	\$50.00							
	Temporary Structure	\$50.00							
	Urban Community Garden, over 5 acres	\$50.00							
	Telecommunication	\$50.00							
	All Other Administrative Permits	\$25.00							
	Food Trucks, Mobile Vending/Food Carts	\$750 plus \$100 for additional location							